

Table of contents:

- Location of Ancona airport (AOI)
- Catchment area
- Catchment area from Google data
- Demographic analysis
- Traffic segmentation
- Passengers historical data
- Cargo historical data
- Passengers and cargo 2019 per month
- Ancona airport passenger network \$19
- Ancona airport network \$19-W19
- Airport bird's-eye view
- Infrastructure pictures

- Corporate Profile of Ancona International Airport S.p.a.
- Technical Data of Ancona Airport (AOI)
- Operational Capacity of AOI
- Main Certifications of Ancona International Airport S.p.a.
- Why choosing Ancona Airport?
- Six good operational reasons to choose Ancona Airport
- Six good logistic reasons to choose Ancona Airport
- Six good economic reasons to choose Ancona Airport
- Contacts





Location of Ancona airport (AOI)



- > STRATEGIC POSITION
- In the heart of Italy
- Located in Marche Region
- In the middle of the Adriatic coastline





- INTERMODAL CONNECTIONS
- AIRPORT RAILWAY STATION: 100 mt
- SHUTTLE BUS: Aerobus «Raffaello» to/from Ancona and Falconara

 Marittima
- HIGHWAY: A14 highway "Ancona Nord" toll point 2 kms
- PORT: Ancona Port with cruises and ferry boats 15 kms



ANCONA INTERNATIONAL *AIRPORT

Catchment Area



Istat data 01/2020

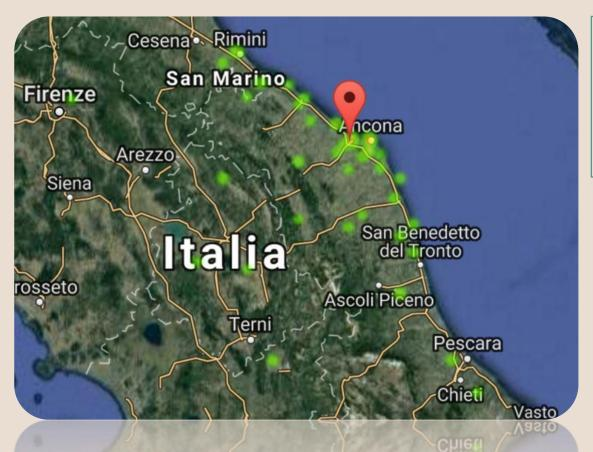
Town	Distance f	rom Ancona	Distance fo	rom Bologna	Distance from Rome		
	in Kms	in minutes	in Kms	in minutes	in Kms	in minutes	
Rimini	94	66'	118	76′	367	240 ′	
Cesena	123	70′	113	59'	320	226′	
Teramo	144	88'	341	191'	203	128′	
Pescara	168	105'	365	224′	239	146'	
Perugia	125	107'	255	154'	200	141'	

Province	Population
Forlì Cesena	395.306
Rimini	336.798
Teramo	303.900
Pescara	316.363
Perugia	646.710
Ancona	467.451
Pesaro e Urbino	356.497
Macerata	310.815
Ascoli Piceno	206.172
Fermo	171.737
TOTAL	3.116.443

The extension of the catchment area varies depending on the destination of the flight

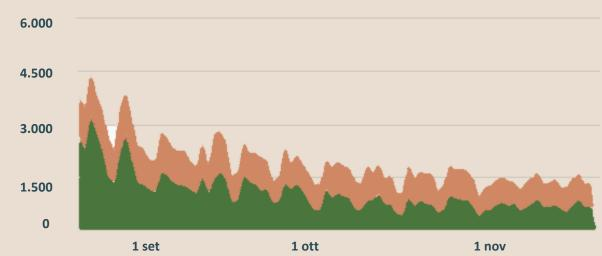


Catchment area from Google data



This is the data given by Google Maps. The origin of Ancona airport passengers is highlighted by the green spots in the maps.

The theoretical catchment area is confirmed from Google Maps data.




These are the number of researches on Ancona airport made through Google search or Google Maps from August 20th to November 19th.

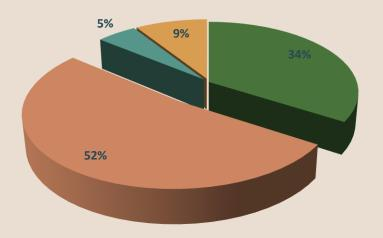


Demographic analysis

Province	0 - 14	15-29	30-64	65+	тот	Average age	Average per-capita capita income in 2018
Ancona	58.681	65.844	224.700	118.226	467.451	46,9	€ 22.071
saro Urbino	45.384	50.724	173.178	87.211	356.497	46,6	€ 20.846
Macerata	38.778	44.518	148.167	79.352	310.815	47	€ 20.914
Fermo	20.617	24.730	82.926	43.464	171.737	47,1	€ 17.953
scoli Piceno	24.104	29.789	99.506	52.773	206.172	47,3	€ 19.797
orlì Cesena	51.117	54.549	192.623	97.017	395.306	46,6	€ 20.939
Rimini	43.826	47.354	167.286	78.332	336.798	46	€ 18.801
Perugia	81.389	90.246	311.324	163.751	646.710	46,9	€ 21.476
Teramo	37.324	45.348	149.876	71.352	303.900	46,2	€ 19.575
Pescara	40.511	46.728	154.086	75.038	316.363	46,1	€ 20.827
Total	441.731	499.830	1.703.672	866.516	3.511.749		€ 20.563
%	12,58%	14,23%	48,51%	24,67%			
Italy	7.727.554	8.955.438	29.099.406	13.859.090	59.641.488	45,7	€ 20.049
%	12,96%	15,01%	48,79%	23,24%			

Traffic segmentation

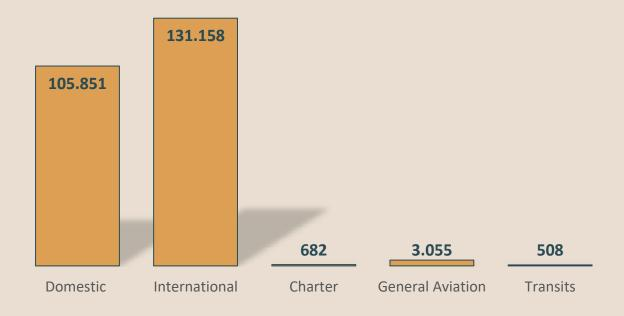




Highly relevant business traffic! 2021 data

High proportion of business traffic

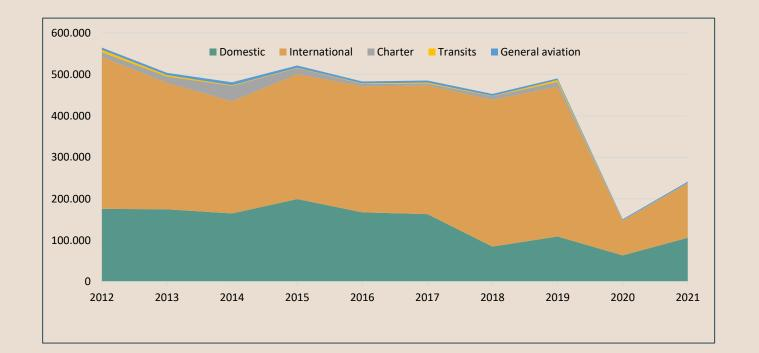
Pax 2021 - Traffic segmentation





Passengers historical data

Passengers traffic	2012	2013	2014	2015	2016	2017	2018	2019	2020	2021
Domestic	175.688	174.556	164.563	199.221	167.178	162.990	84.552	108.193	63.369	105.851
International	365.877	304.877	270.387	301.055	303.863	309.515	354.165	356.791	83.731	131.158
Charter	11.786	14.988	37.225	14.711	6.007	4.967	8.427	16.488	974	682
Transits	5.534	3.634	1.679	899	1.089	2.493	801	4.471	312	508
General aviation	5.691	5.337	6.819	5.179	4.443	5.072	4.622	3.892	2.292	3.043
Total	564.576	503.392	480.673	521.065	482.580	485.037	452.567	489.835	150.678	241.242





Cargo historical data

CARGO TRAFFIC (Kg)	2012	2013	2014	2015	2016	2017	2018	2019	2020	2021
Freight	6.071.795	5.813.099	5.873.166	5.919.263	6.106.093	6.808.600	6.740.585	7.021.335	5.581.286	6.895.742
Mail	792.897	842.960	1.117.429	793.248	0	0	0	0	5	1
Total freight and mail	6.864.692	6.656.059	6.990.595	6.712.511	6.106.093	6.808.600	6.740.585	7.021.335	5.581.291	6.895.743






Passengers and cargo 2021 per month





Airport bird's-eye view



Infrastructure pictures










ANCONA INTERNATIONAL *AIRPORT

Infrastructure pictures





Watch the institutional video

Corporate Profile of Ancona International Airport S.p.a.

	CORPORATE INFORMATION
Major shareholder	Njord Adreanna (91,5%)
Minor shareholder	Marche Region (8,5%)
President	Hamish Nial Malcom de Run
CEO	Carmine Bassetti
Board of Directors	Hamish Nial Malcom de Run, Carmine Bassetti, Antonio Gitto
Board of Auditors	Emanuele Palanga, Michele Brocchini, Milena Annibali, Claudio Ceccarelli, Andrea Albonetti Albonetti
Indipendent Auditors	ACG Auditing & Consulting Group Srl
Employees	74

Ancona International Airport SpA is member of:

- Assaeroporti, the association that represents Italian airports;
- ACI Airport Council International, the world organization of airport operators (600 operators -1700 airports 177 countries)

As Airport Operator, Ancona International Airport S.p.A. guarantees:

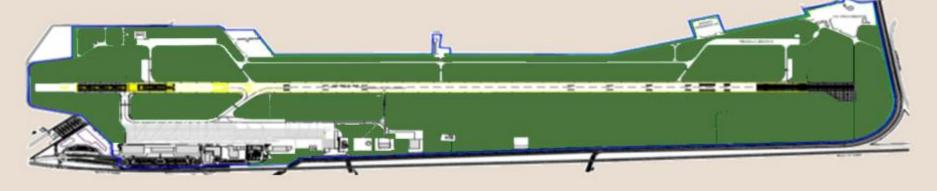
- development, handling, planning, realization and maintenance of airport infrastructure and plants;
- management of commercial areas;
- coordination of private operators of the airport according to Art. 705 of the Navigation Code.

As Handling Agent, Ancona International Airport S.p.A. guarantees all handling services.



Technical Data of Ancona Airport (AOI)

ACTUAL	PLANNED
Runway Figures	
RWY TORA TODA ASDA LDA	
04 2965 2995 2965 2768	Unchanged
22 2965 3025 2965 2810	•
AD Elevation 50 ft (15m)	
Runway Bearing Strenght PCN 100 F/A/X/T	
FLIGHT INFRASTRUCTURE	
Annex 14 ICAO: Code 4 D (Wingspan 52 mt escluso)	Unchanged
Approved aicraft operations with a higher code letter 4 E (Wingspan 65 mt escluso)	, and the second
NAVIGATION AIDS	
Runway 22 - ILS CAT 1	ILS CAT 3
Le SID of CTR Ancona allow to be quickly routed on ATS routes attested on ANC VOR, RNAV (GNSS) RWY 22	
RWY 22	
Runway 04 – SALS 420 mt	Non-precision instrumental
Non instrumental runway	runway






Operational Capacity of AOI

OPERATIONA OPERATIONA	AL FACILITIES AIR SIDE					
IATA CODE	AOI					
ICAO CODE	LIPY					
Runway	04 -22					
Opening hours	H18					
Fire category	8					
Airside surface	189 ha					
Fuel company	Air BP Italia Spa					
Parking stands	14 + 1 hel					
ATS / Operator	ENAV/ H18					
Meteo / Operator	ENAV					
OPERATIONAL FACILITIES LAND SIDE						
Passengers Terminal Surface	7.200 m					
Gates	3					
Check-in counters	6					
Conveyor belts baggage reclaim	2					
Car parking Places	621					
OPERATION.	AL FACILITIES CARGO					
Outbound Services	Inbound Services					
Cargo acceptance and storage	Inbound car <mark>go acceptance</mark>					
Document and freight checks	Check of documents and freight					
Special load	Notification of irregularities					
Customs clearance	Delivery of documents					
DGR check	Storage of freight in different warehouse areas					
Pallets build up	Fee collection					
Freight x-ray						



Main Certifications



March 18th 2013
35 years Concession by Enac
and the Ministry of Transport



Airport Certificate



Handler Certificate

ANCONA
INTERNATIONAL

**AIRPORT

Why choosing Ancona Airport



Six good operational reasons to choose Ancona Airport

- New infrastructure, made in glass and steal, inaugurated in December 2004: bright, open, innovative;
- Easy operations for passengers (check-in, security checks and gate very close one to each other) and aircraft turnarounds;
- New facilities customized for tourists: customs tax free, tax free refund, wider choice of goods in airport shops, new shops to be opened soon;
- Opportunity to deal just with one single supplier as Ancona International Airport is both handler and Aerodrome Operator;
- Not a seasonal Airport, acting both on passengers and cargo business;
- High percentage of Business Travel (good balance between leisure and business).



Six good logistic reasons to choose Ancona Airport

- Strategic gateway connecting Eastern Europe, the Balcans and the South Eastern EMEA;
- Located right in the middle of the Adriatic Coast (between VCE/BRI);
- Perfectly connected to the railway network, thanks to a new Aerobus service which links the airport to Ancona and Falconara railway stations. At 100 metres distance Castelferretti railway station with departures to Falconara, Ancona, Jesi and Fabriano;
- Part of AdriaLP (Adriatic Logistic Platform) which includes Port of Ancona, Interporto Marche and Ancona Airport. This is an integrated
 platform of logistic infrastructures which supports all means of transportation (sea, airway, railway and road) for domestic and
 international goods;
- Positioned in a beautiful landscape, with possibilities of taking part to tour packages of Italy (Rome 3 hours drive, Venice 3 hours drive,
 Napoli 4 hours drive).
- Flights to different destinations in Europe;



Six good economic reasons to choose Ancona Airport

- Competitive prices and incentive scheme for strategic partners;
- Heavy and regular support to airlines through a massive communication campaign throughout the enlarged catchment area;
- Strong partnership between AOI airport, carriers and tour operators;
- Quarterly meetings with local Tour Operators and Travel Agencies and constant contacts with 126.000 corporations across the whole catchment area;
- Local market with huge potential for growth;
- High demand of cargo shipment



Contacts

Laura Cerasa

Angela Testasecca

Sales and Marketing department

Sales and Marketing Manager

Aviation Business

Tel. +39 (0) 71 2827 294

<u>laura.cerasa@ancona-airport.com</u>

Tel. +39 (0) 71 2827 335

<u>angela.testasecca@ancona-</u> <u>airport.com</u>

Thank you for your attention!

